THE COUNCIL OF THE BOROUGH OF GUILDFORD CONSUMPTION OF INTOXICATING LIQUOR IN DESIGNATED PLACES

Byelaws made by the Council of the Borough of Guildford under Section 235 of the Local Government Act 1972 for the good rule and government of the Borough of Guildford and for the prevention and suppression of nuisances and Section 164 of the Public Health Act 1875 and Sections 12 and 15 of the Open Spaces Act 1906 with regard to public walks, pleasure grounds and open spaces

Interpretation

1. In these byelaws:

"the Council" means the Council of the Borough of Guildford;

"designated place" means any place specified in the Schedule and for the purposes of identification shown shaded yellow on the two plans which form part of these byelaws excepting:

(a) any area which is within the curtilage of any licensed premises or registered club;

or

(b) any place at which the sale of intoxicating liquor is or has, within the previous
 20 minutes, been authorised by virtue of an occasional licence or an occasional permission;

"intoxicating liquor" means spirits, wine, beer, cider and any other fermented, distilled or spirituous liquor with an alcohol content exceeding 0.5% by volume;

"licensed premises", "registered club" and "occasional licence" have the same meanings as in the Licensing Act 1964;

"occasional permission" has the same meaning as in the Licensing (Occasional Permissions) Act 1983.

Extent

- 2. (1) These byelaws apply to all designated places.
 - (2) Notice of the effect of these bylaws shall be given by signs placed in such positions as the Council may consider adequate to inform persons using designated places.

Consumption of Intoxicating Liquor in Designated Places

3. Any person who consumes intoxicating liquor in a designated place after being warned by a constable not to do so shall be guilty of an offence PROVIDED that no offence is committed by a person who consumes intoxicating liquor purchased from adjoining licensed premises in any delineated area in respect of which there is at that time in force a permit granted by the Council to the licensee of such premises to use the highway for the provision of facilities for refreshments under its powers in Section 115(E) of the Highways Act 1980.

Penalty

4. Any person offending against bylaw 3 shall be liable on summary conviction to a fine not exceeding level 2 on the standard scale.

SCHEDULE

Highways (including all streets, roads, cul-de-sacs and unnamed passageways)

Alexandra Terrace Footways beneath Friary Bridge

Bedford Road Footway between Victoria Court and North Place Day Centre

Bridge Street Leapale Road

Bridge Street Passage London Road, from High Street to railway line

Bright Hill Market Street
Castle Arch Martyr Road
Castle Hill Mary Road

Castle Square Milkhouse Gate

Castle Street Mill Lane
Chapel Street Millbrook
Chertsey Street Millmead
College Road North Street

Commercial Road Onslow Street, including overhead link to Friary Centre

Dene Road Park Street, including subway

Denmark Road Pheonix Court

Eastgate Gardens Quarry Street, to footbridge opposite Quarry Gate

Epsom Road, from High Sandfield Terrace

Street to Jenner Road South Hill, to junction with Castle Hill

Farnham Road, to junction

with Bridge Street including subways

Stoke Road, Chertsey Street to junction with York Road

Swan Lane

Sydenham Road

Friary Street including The Bars

Friary Passage

Haydon Place The Billings footway

High Street Tunsgate

Jefferies Passage Ward Street

Jenner Road, Epsom Road

to junction with Sydenham

Road

Walnut Tree Bridge

Walnut Tree Close, to Signal Bridge

Laundry Road Woodbridge Road, North Street to Commercial Road

Leapale Lane York Road, including subways

Car Parks

Alexandra Terrace Eastgate Gardens

Bedford Road, surface and

multi-storey car parks

Electric Theatre

Farnham Road, including periphery footway

Bright Hill Leapale Road

Castle Car Park Mary Road

Civic Hall Mill Lane & Millbrook

College Road York Road

Forecourt and Yards

Bus Station, Commercial Road Holy Trinity Church – front and rear

Cinema, Bedford Road – front

and side facing River Wey

Ranger House – public paved terrace

The Old Wharf, Millbrook

Electric Theatre Wey House – public paved terrace and footpaths

Friary Street

Gardens, Open Spaces, Pleasure Grounds

Allen House Grounds Quakers Acre, North Street

Castle Cliffe Gardens Racks Close

Castle Grounds Stoke Park Gardens

Foxenden Quarry Waverley Mead

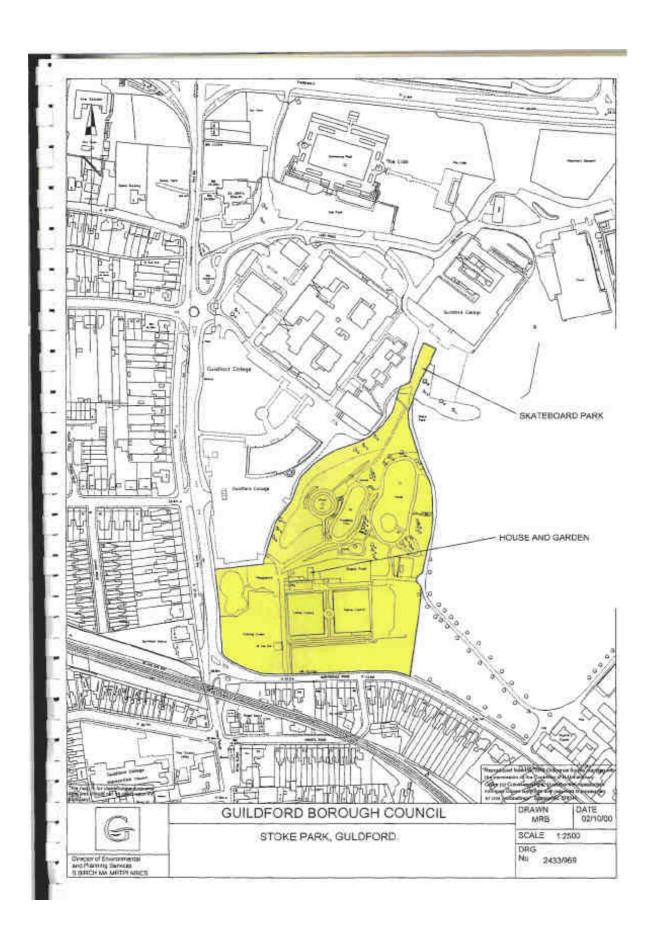
London Road, areas around

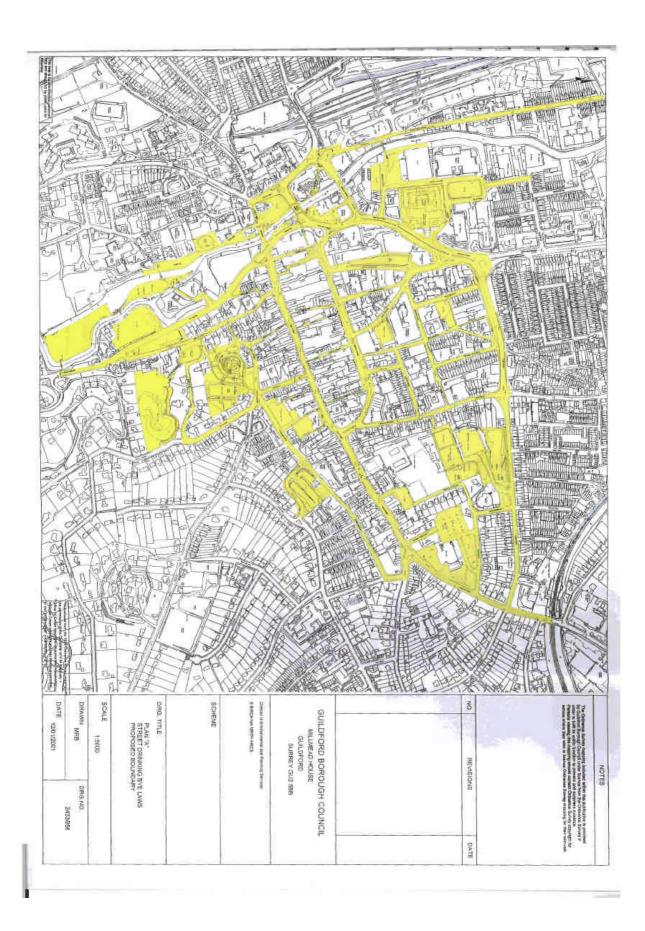
Civic Hall

Westnye Gardens

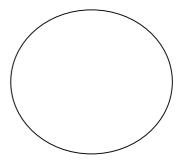
Millmead York Road, area fronting St Joseph's Church

Ornamental garden between Millbrook and Quarry Street





THE COMMON SEAL of THE)
COUNCIL OF THE BOROUGH)
OF GUILDFORD was hereunto)
affixed in the presence of:-)




Sallie Thornberry Mayor

Richard G Lingard
Deputy Clerk and Solicitor

22 January 2001

The foregoing byelaws are hereby confirmed by the Secretary of State and shall come into operation on the ninth day of April 2001.

Signed by authority of the Secretary of State



T. K. COBLEY
Head of Unit
Constitutional and Community Policy Directorate

Home Office LONDON, SW1

This printed copy of the byelaws is a true copy of the byelaws as confirmed by the Secretary of State.